PENDLETON PARKS & RECREATION

865 Tutuilla Road Pendleton, OR 97801 Phone: 541-276-8100 Fax: 541-276-9789

www.pendletonparksandrec.com



Walk Pendleton



Go Play Outside!



Trails Around Town Pendleton offers many in-town options for

getting out there and stretching those legs a little.

Tel: 541-276-8100

www.pendletonparksandrec.com

MAKE WALKING A HABIT

Walking as exercise is easy on your body, it lets you set your own pace, and it can be done just about anywhere. Try one of several trails around Pendleton, along the river, in a park or even through the cemetery. Scenic, flat, rolling, short or long, there's a little something for everyone. Public restrooms are available at ALL of these parks (except the cemetery) beginning April 1st; some parks have year-round restrooms.

Is weather keeping you inside? Consider joining the Walking for Wellness group at the Helen McCune Gymnasium. This program is now FREE, thanks to a core group of volunteers. We have year-round walking hours—no more excuses! Call the Pendleton Parks and Recreation Office at 541-276-8100 or get the details from our website, www.pendletonparksandrec.com.

> Before beginning any exercise program, be sure to check with your physician.












Pendleton: Where to Walk

Directions assume you are traveling south on Highway 395 South (Southgate).

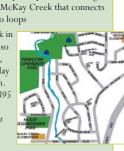
McKAY NEIGHBORHOOD PARK




COMMUNITY PARK

SW 44th.

Length: East Loop 1/2 mile West Loop 1/2 mile Surface: asphalt Grade: level except for pedestrian bridge across McKay Creek that connects the two loops This 30-acre park in SW Pendleton also has tennis courts, ball fields, and play areas for children. Directions: Hwy. 395 S, turn r. at Southgate Pl., r. at SW Quinney, r. at



GRECIAN HEIGHTS PARK



OLNEY CEMETERY

Length:	choose from many loops	
Surface:	asphalt	
Grade:	rolling grade changes, some rather	
	steep areas at top of the cemeter	
Mature trees and		

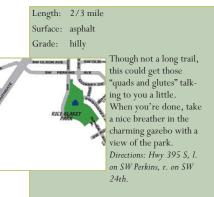
slightly challenging CATTLE grade changes make Olney Cemetery a great spot to bump up your routine a little. The cemetery may be a surprising recommen-TREEHA PET CEMI dation for a walking trail but try it some-

time and you'll discover its appeal. Sorry, no restrooms. Directions: Hwy. 395 S, 1. at SW Tutuilla Rd.

PARK

MONUMENT

RICE-BLAKEY PARK



PENDLETON RIVER PARKWAY

Length:	2.8 miles
Surface:	asphalt
Grade:	level

Primary trailheads are located at Main Street & SE Byers (Brownfield Park), SW 10th and Court (Roy Raley Park), and SW Westgate Place and Westgate (Hwy. 30). Off-street parking can be found at the Westgate Place cul-de-sac, next to Trailhead Park (map to right).



